







# Central Avenue Complete Street Concept Proposal

Workshop #1: Existing Conditions and Ideas | April 2015

#### **Project Team**

- City of Alameda Staff
  - Gail Payne, Public Works Transportation Coordinator
- PlaceWorks
  - Sarah Sutton, Principal-in-Charge
  - Melissa Erikson, Senior Associate Landscape Architect
  - Christine Wilson, Project Landscape Designer
- Kittelson & Associates
  - Alice Chen, Principal Planner
  - Laurence Lewis, Associate Transportation Planner
  - Amy Lopez, Transportation Analyst
- Bike Walk Alameda



#### Agenda

- Welcome / Introductions
- Presentation
  - Project Overview
  - Existing Conditions
  - Ideas
- Break-out Groups
- Next Steps





#### Project Overview: Schools

- Schools West Alameda (approx. 4,500 students)
  - Academy of Alameda Middle School
  - Alameda Community Learning Center
  - Alameda Science and Technology Institute
  - Encinal High School
  - Junior Jets Middle School
  - Nea
  - Paden Elementary School
  - Ruby Bridges Elementary School

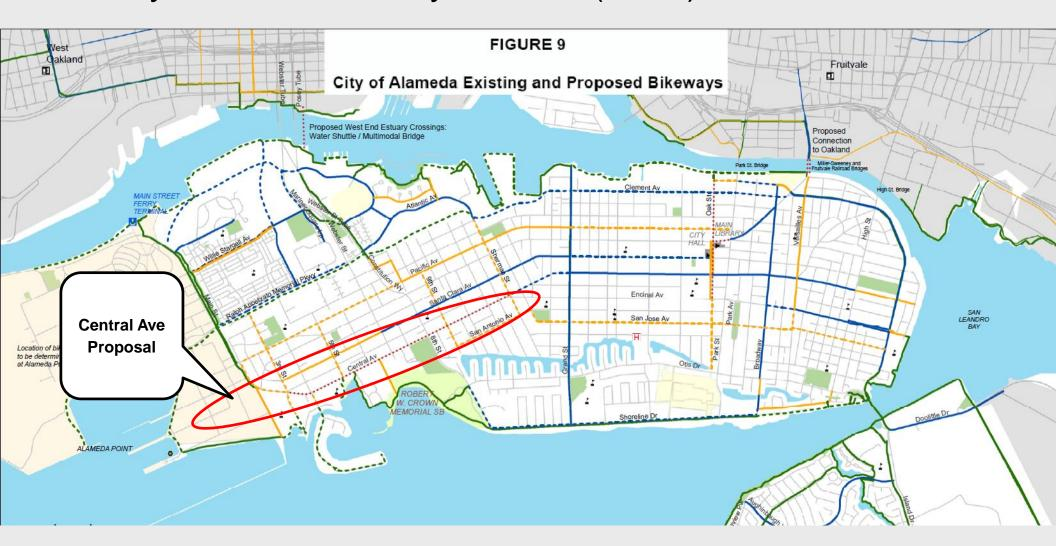
- School, transit, truck and neighborhood access
- Two five-legged intersections (Third/Taylor and Sherman/Encinal)
- Bikeway treatments
- Potential reduction of travel lanes, a "road diet"



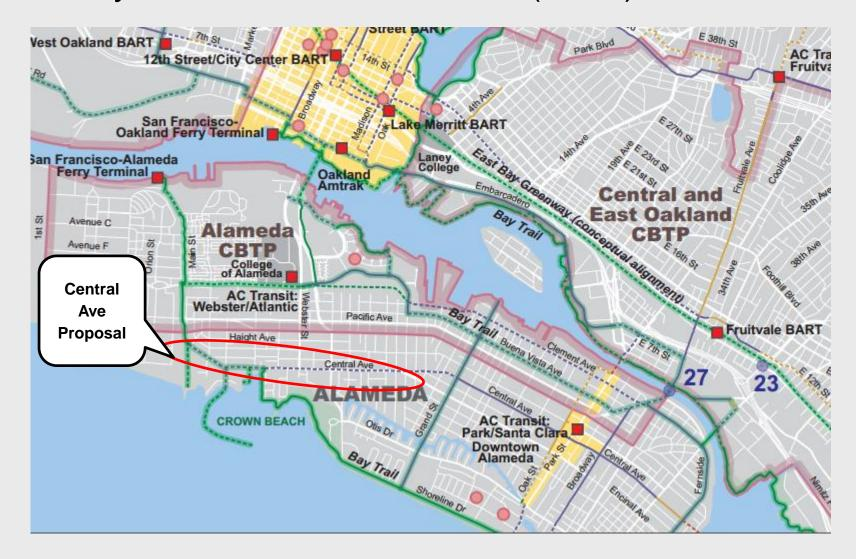
- General Plan Transportation Element
  - Goals
    - Circulation
    - Livability
    - Transportation Choice
    - Implementation
  - Street Classifications
    - Truck Route
    - Transit Priority Street
    - Bicycle Priority Street



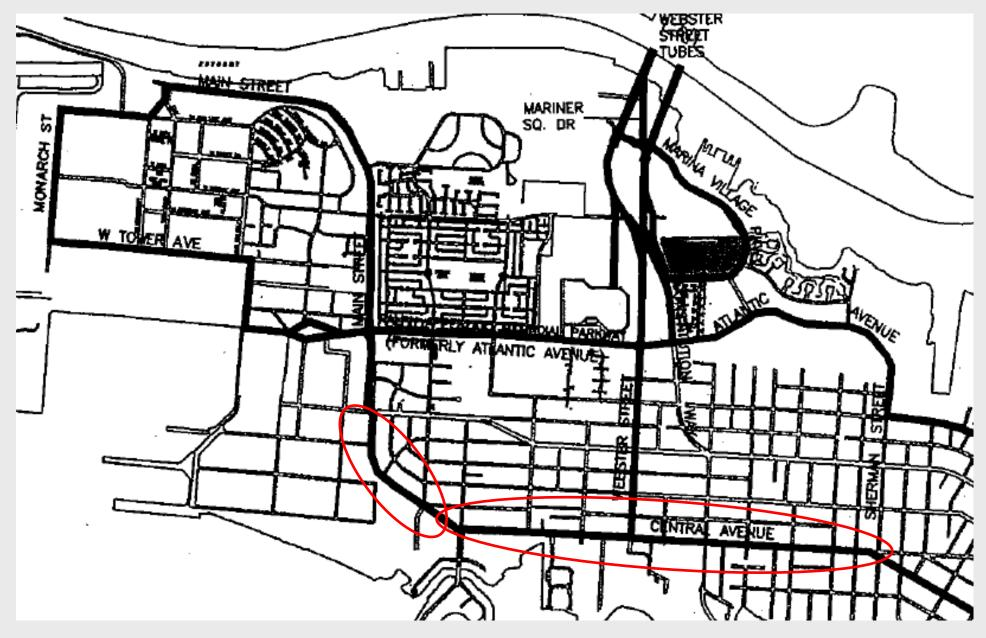
City of Alameda Bicycle Plan (2010)



Countywide Bike & Ped. Plans (2012)



## Project Overview: Truck Route Map



#### **Project Goals**

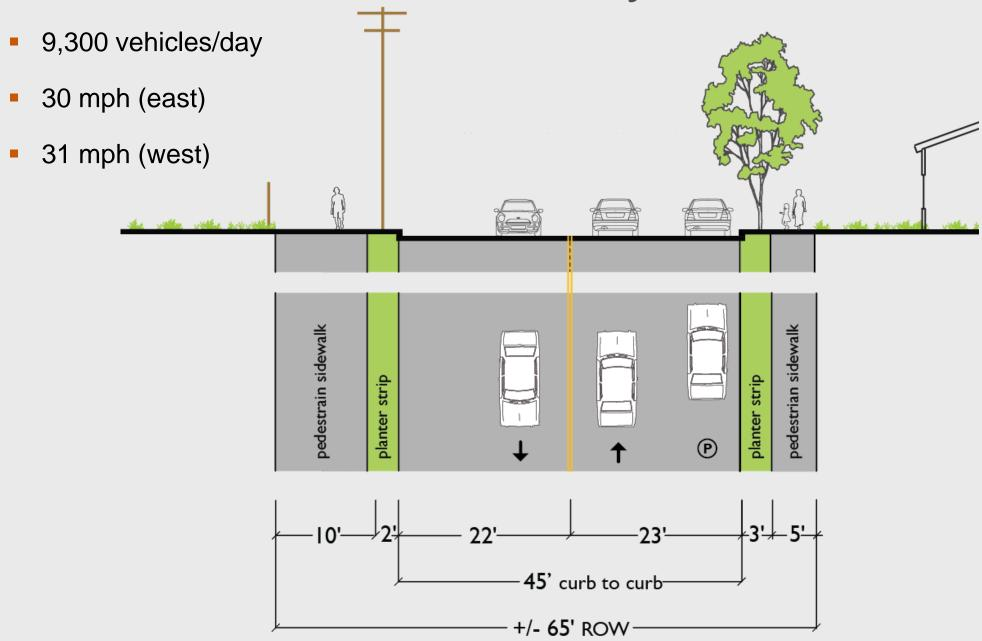
- Encourage bicycling and walking
- Improve the streetscape
- Traffic calming
- Improve public access to the SF Bay
- Encourage transit use
- Revitalize West Alameda
- Improve truck access
- Others?



#### **Existing Conditions**



#### Pacific/Main to Third/Taylor



#### Previous Planning Efforts

- Alameda Point Master Infrastructure Plan (2014)
- Third/Taylor Intersection Improvements (2013)



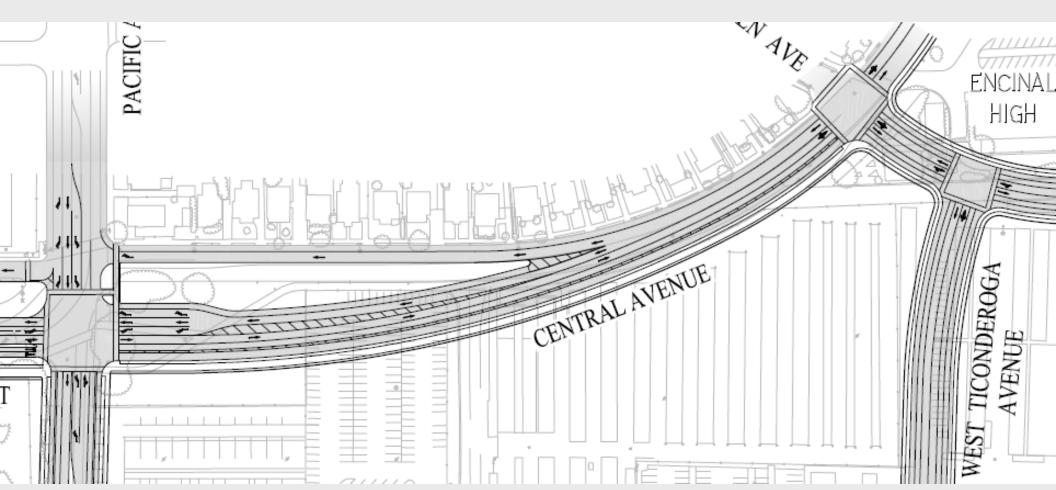
# Pacific/Main to Lincoln

- Alameda Point Master
   Infrastructure Plan (2014)
  - Shifts street towards Alameda Point
  - Removes offset
  - Provides on-street parking on both sides
  - Installs bikeway



#### Pacific/Main to Lincoln


Preliminary Concept



Source: Alameda Point Master Infrastructure Plan (2014)

#### Pacific/Main to Lincoln

Preliminary Concept





## Bay Trail


- Address gap in the existing Bay Trail
  - Encinal Boat Ramp access road



**Encinal Boat Ramp Access Road** 

#### Encinal High School (Lincoln to Third/Taylor)

- School drop-off area
- AC Transit bus stop
- City property (25 feet)

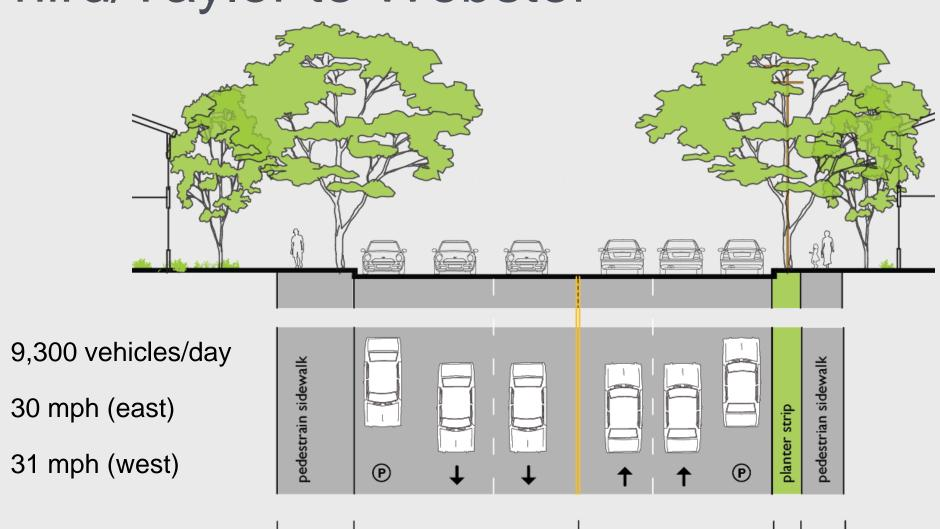


#### Third/Taylor

- Conducted outreach in 2013
- Installed curb extension on south side
- Little support for restricting movements to and from Taylor
- Traffic signal?



#### Third/Taylor to Webster



#### Fourth, Fifth & Sixth Streets

- Excess pavement west of Fourth Street
- Paden Elementary School
- Commercial at Fifth Street
- Access to Crab Cove and SF Bay Trail

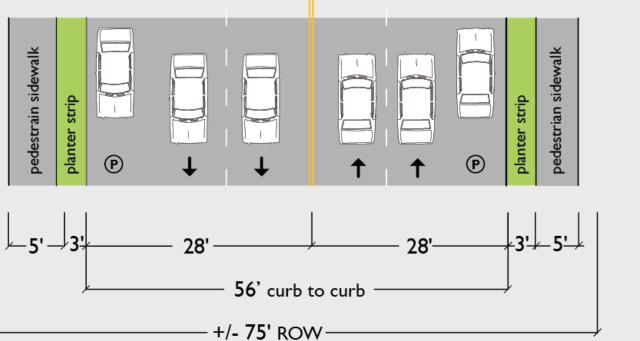




#### Webster to Sherman/Encinal



- Caltrans Jurisdiction (State Route 61)
- 7,600 vehicles/day
- 32 mph (east)
- 33 mph (west)
- 65' curb to curb
   Page to Eighth



### Webster to Eighth

- Caltrans State Route 61
- AC Transit bus stops and turns
- Mixed land uses
- Wider betw Page and Eighth = 65 ft





## Eighth to Sherman/Encinal

- Caltrans State Route 61
- Mostly residential
- Uncontrolled marked crosswalks
- Tree canopy



#### What do you think?

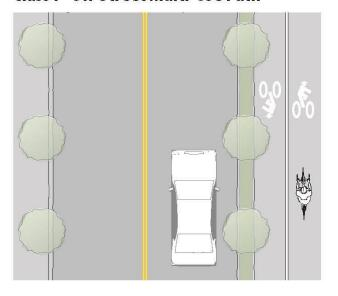
#### **Project Concept Ideas:**

- Bikeway / road diet
- Pedestrian crossings
- Accessibility
- Streetscape (e.g., gateway, trees)
- New sewer and storm water lines
- Underground utilities
- Pavement resurfacing
- Truck and bus access

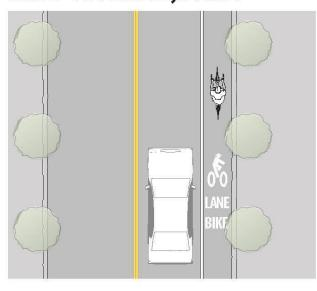


## Bikeway Types

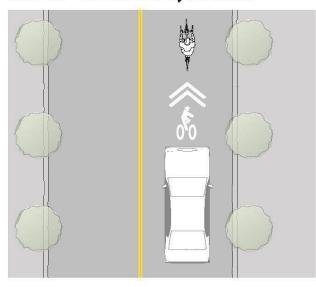
Class I - Off-Street Multi-Use Path



Class II - On-Street Bicycle Lane



**Class III - On-Street Bicycle Route** 









#### Bikeway Types

**Class IV: Buffered Bike Lanes** 



Class IV: Parking Protected Bike Lanes

http://theexpiredmeter.com/2011/07/city-unveils-

first-protected-bike-lane-more-coming/





#### **Road Diets**

- Reduce motor vehicle travel lane(s)
- FHWA identifies volumes below 15,000/day as feasible
- Benefits
  - Decrease lanes for pedestrians to cross
  - Allow for better visibility of pedestrians
  - Improve circulation for bicyclists
  - Reduce speeding and collisions



#### What do you think?

Street Name	Vehicles/ Day
Atlantic Avenue (Buena Vista to Constitution Way)	10,956
Broadway (Santa Clara Avenue to Otis Drive)	10,552
Fernside Blvd (Tilden Way to High Street)	8,550
Central Avenue (Main to Webster)	9,327

#### Break-out Groups

- Ground Rules
  - Be safe
  - Be respectful
  - Be responsible
  - Be an ally
  - = Better Together!



#### Break-out Groups

- 1. Introductions
- 2. Select Spokesperson
- 3. Goals/Priorities
- 4. Existing Conditions
- 5. Project Concept Ideas
- 6. Spokesperson Report Back







#### Next Steps

- Open Forum: <a href="http://alamedaca.gov/public-works/open-forum">http://alamedaca.gov/public-works/open-forum</a>
- Transportation Commission: May 27, 2015
- Community Meeting #2: Concepts June 4
- Community Meeting #3: Preferred Concept,
   September 17
- Transportation Commission:
   November 18

Transportation Dollars

**Central Avenue Plan** 

**#Alameda** 

#### Comments or Questions?


- Open forum: http://alamedaca.gov/public-works/open-forum
- Contact: Gail Payne at 510-747-7948 or gpayne@alamedaca.gov
- Project web page:

http://alamedaca.gov/public-works/central-avenue-complete-street















# Central Avenue Complete Street Concept Proposal

Workshop #1: Existing Conditions and Ideas | April 2015

