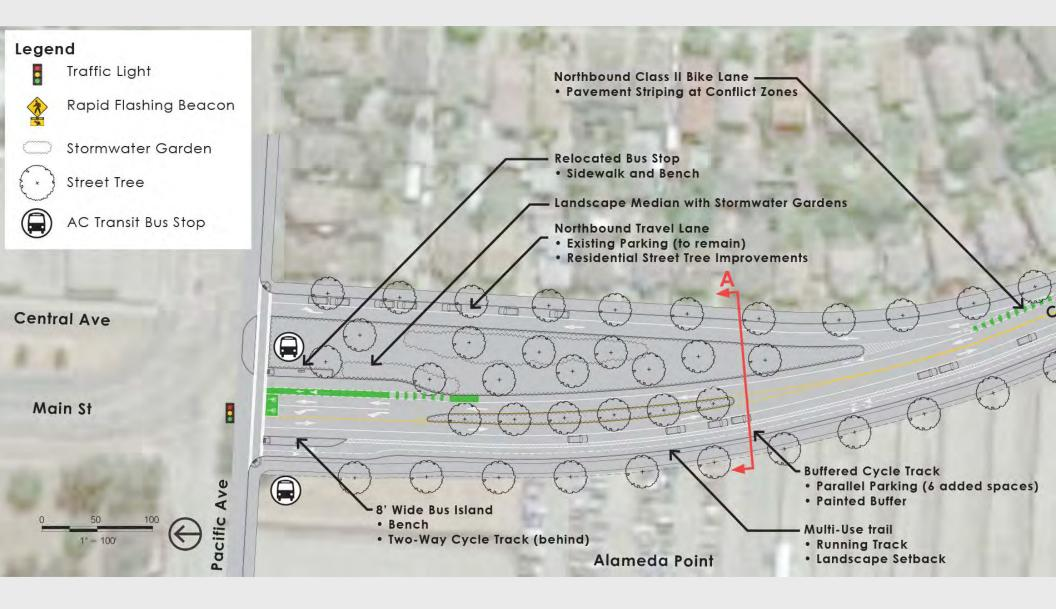
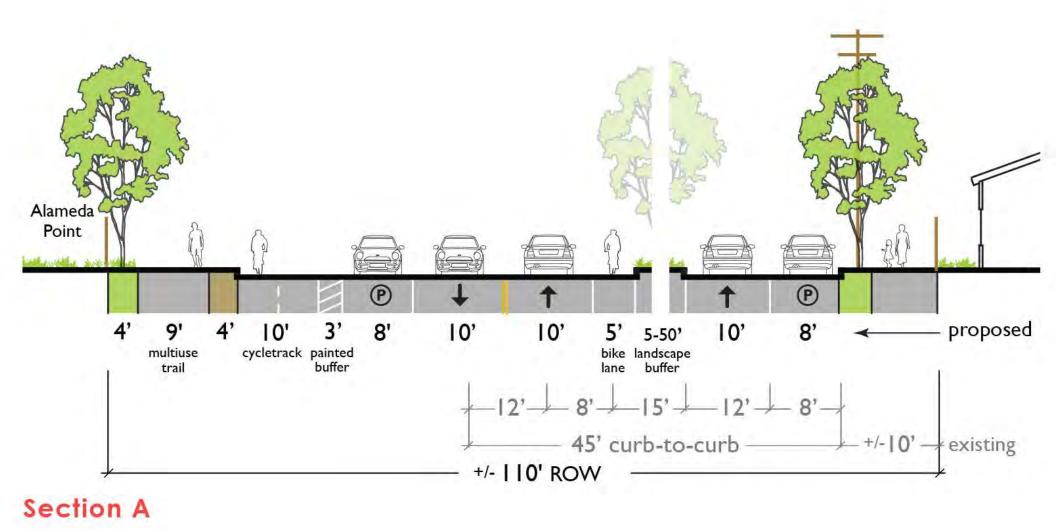
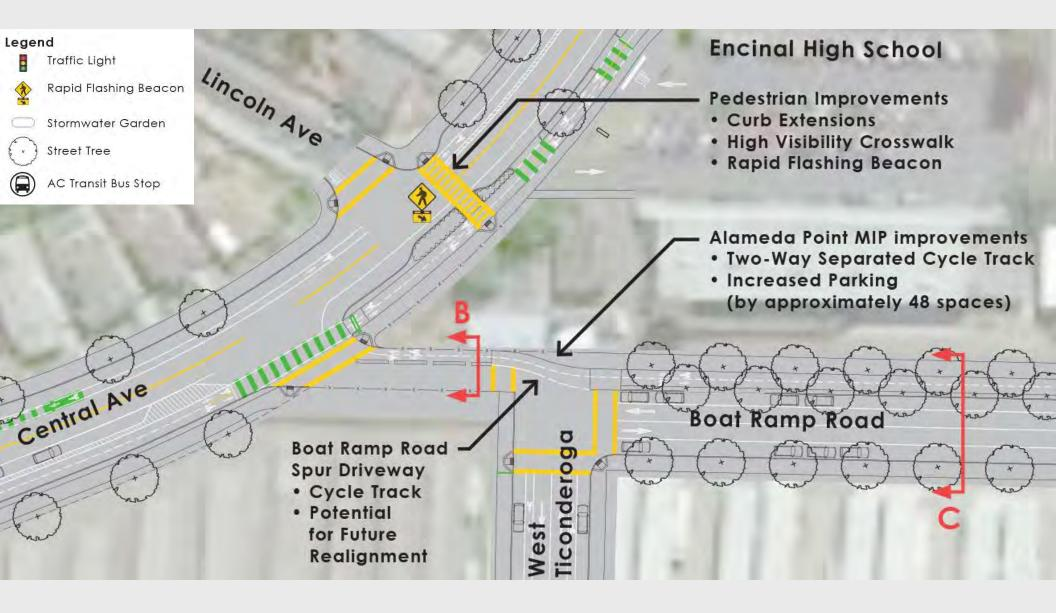
Concept Design: Pacific/Main/Central



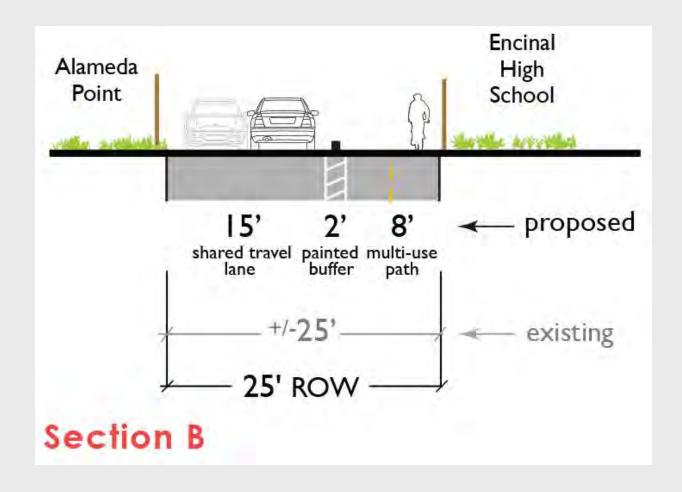
Concept Design: Pacific/Main/Central



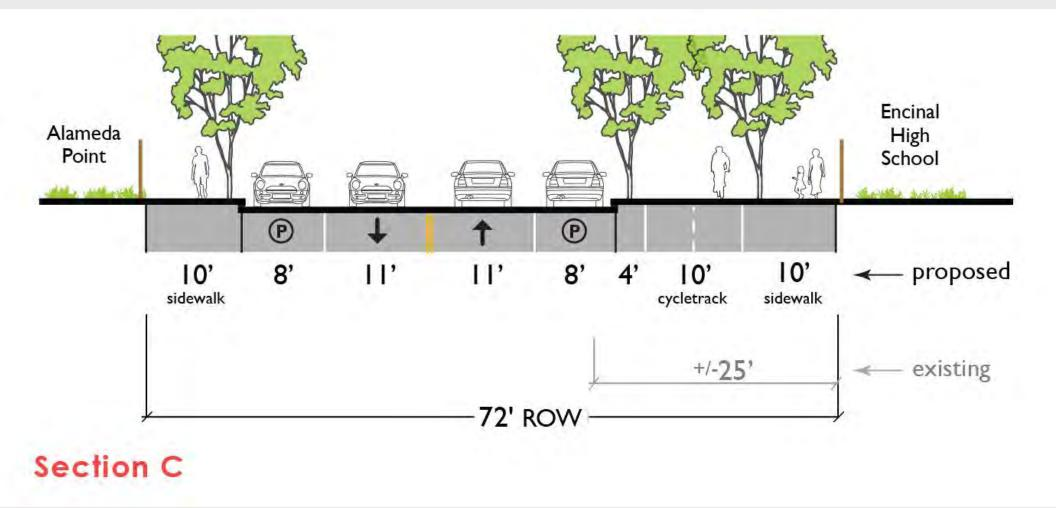
Concept Design: Lincoln/Boat Ramp



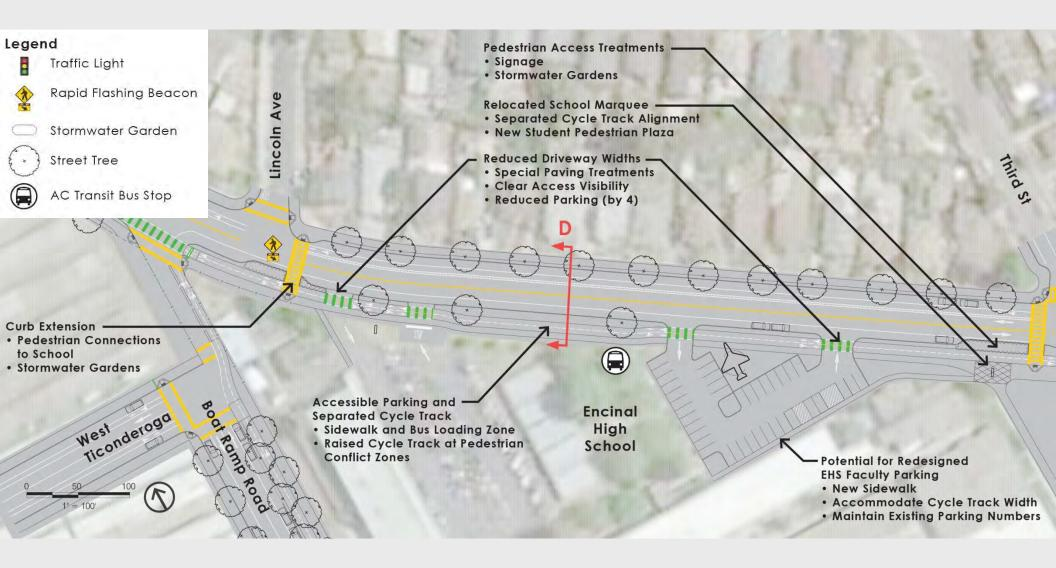
Concept Design: Boat Ramp Road



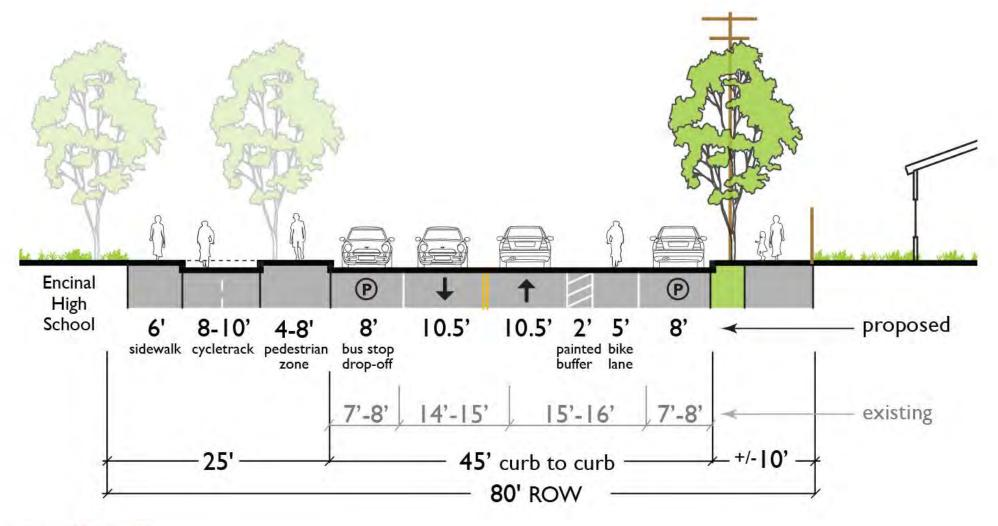
Concept Design: Boat Ramp Road



Concept Design: Encinal High School

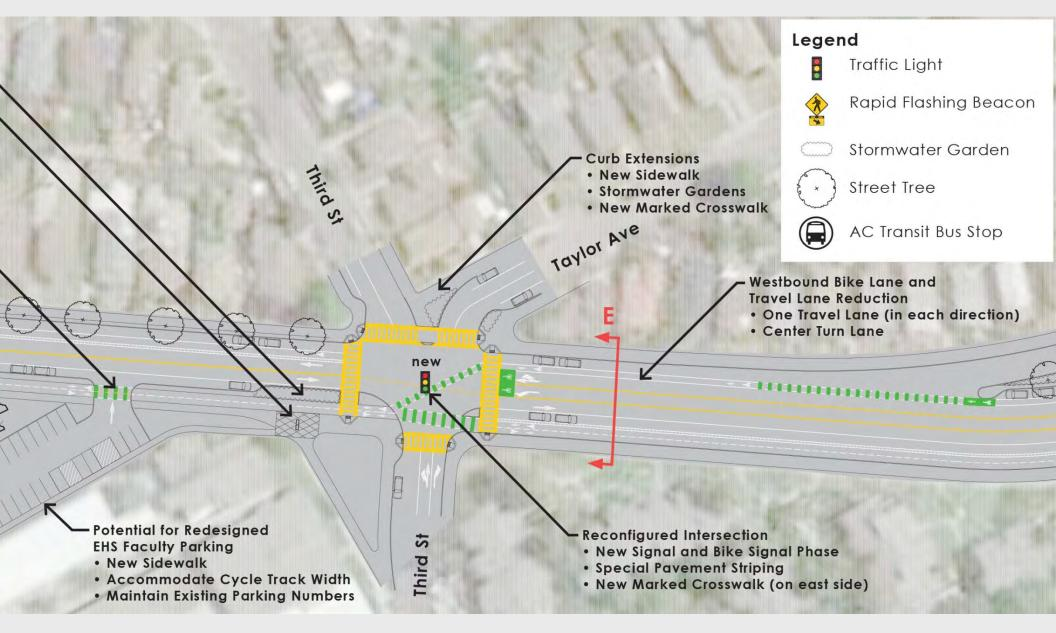


Concept Design: Encinal High School

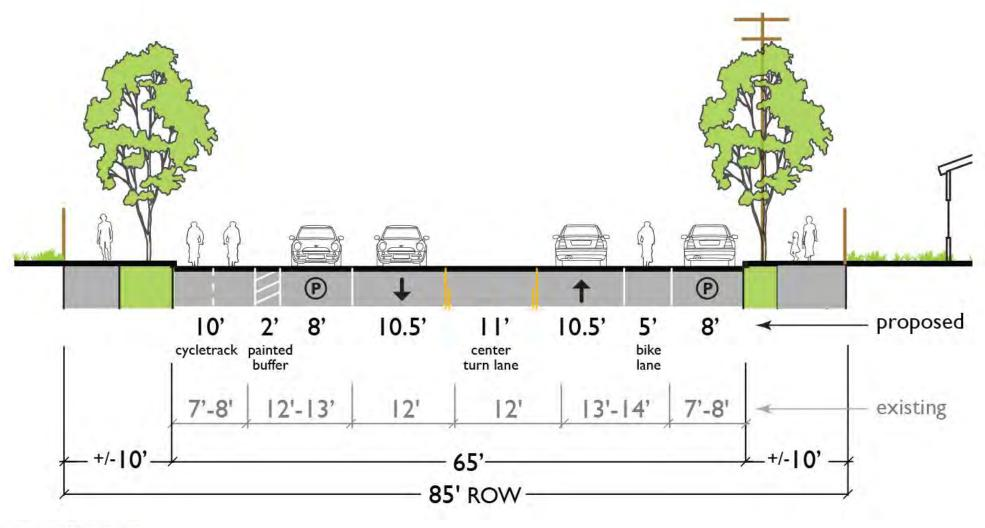


Section D

Concept Design: Third/Taylor/Central

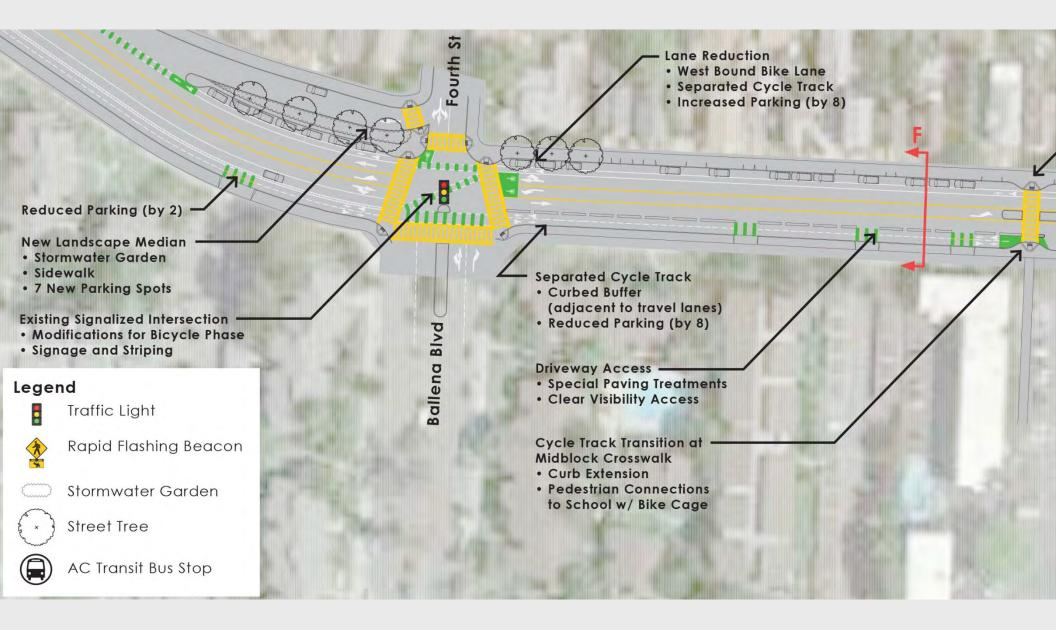


Concept Design: East of Third/Taylor

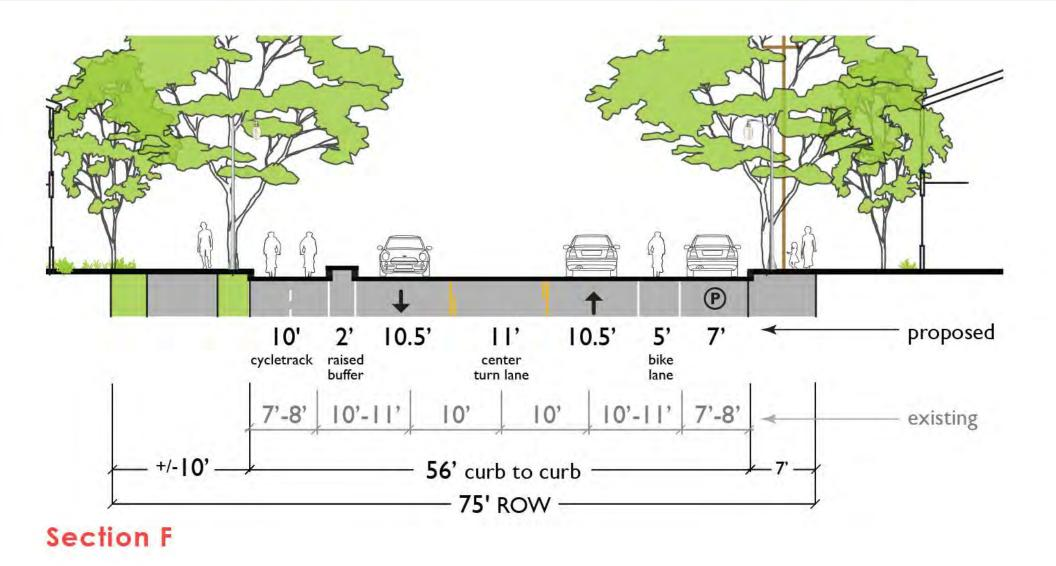


Section E

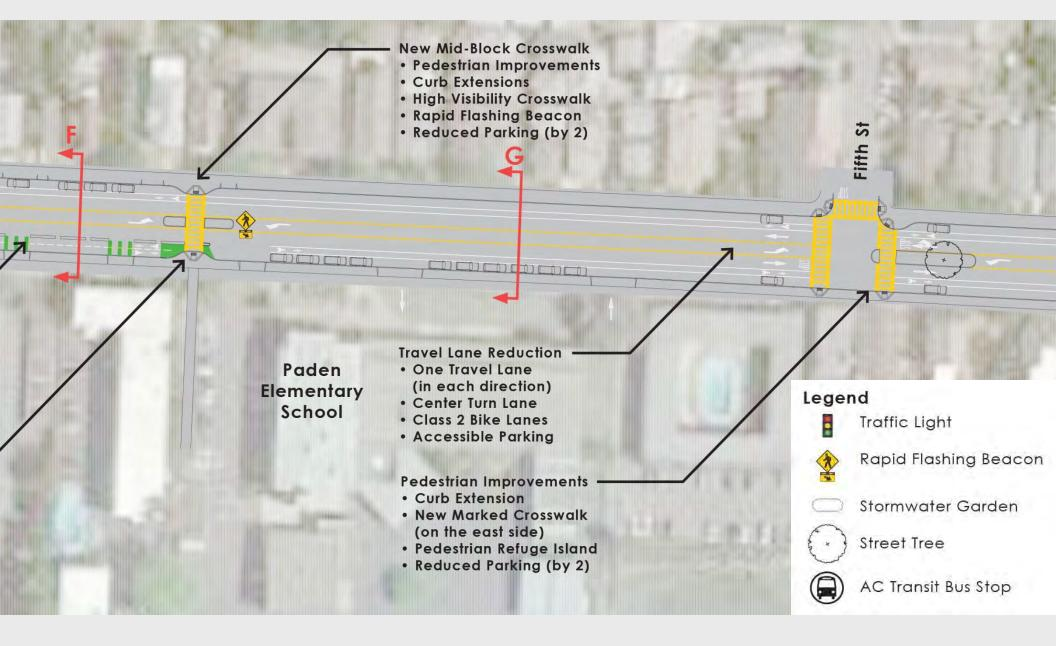
Concept Design: Fourth/Ballena/Central



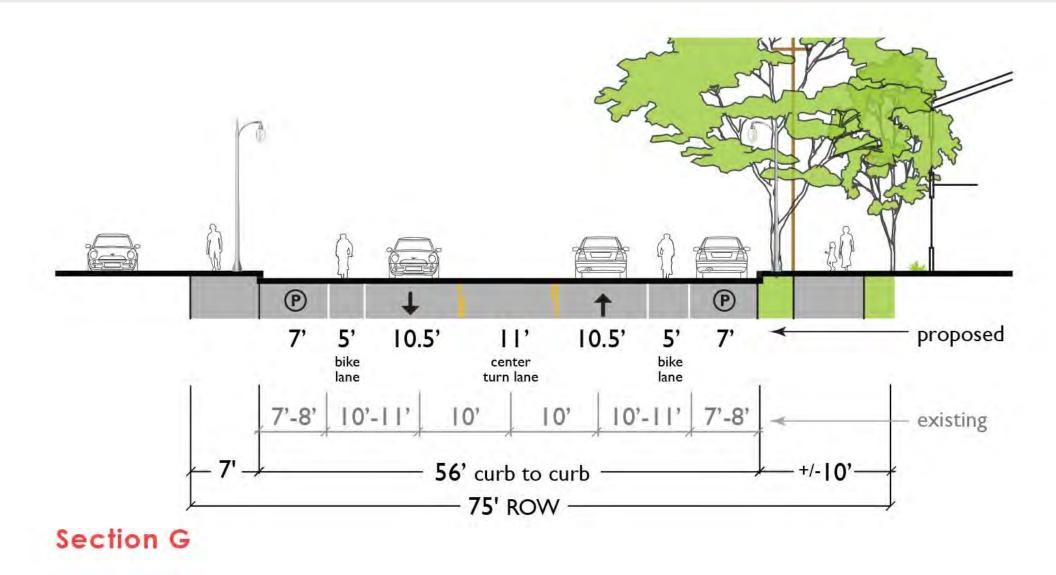
Concept Design: West of Paden



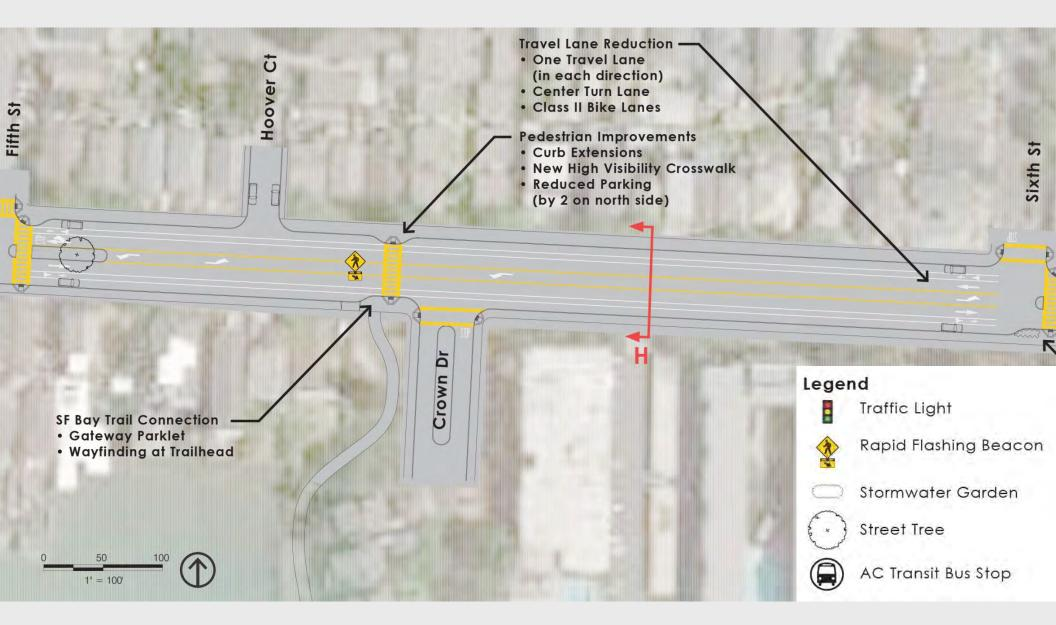
Concept Design: Paden Elementary



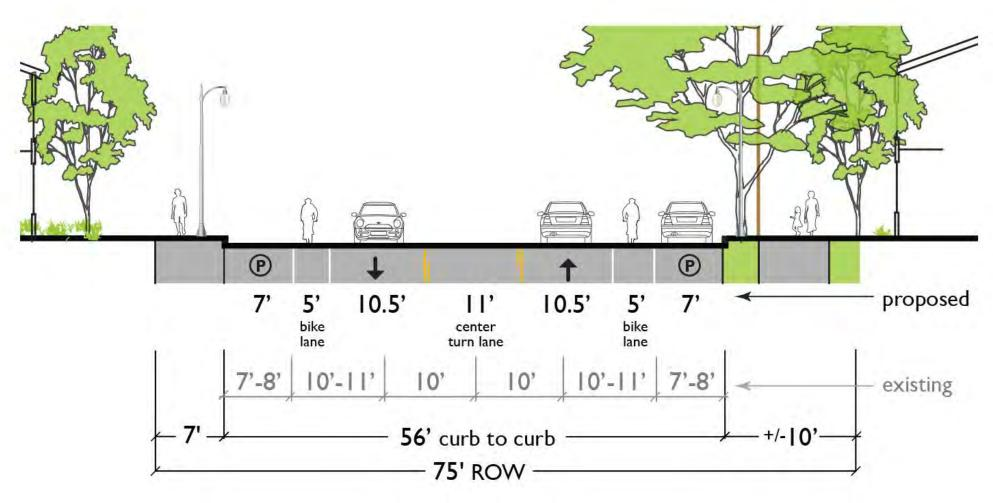
Concept Design: East of Paden



Concept Design: Fifth to Sixth

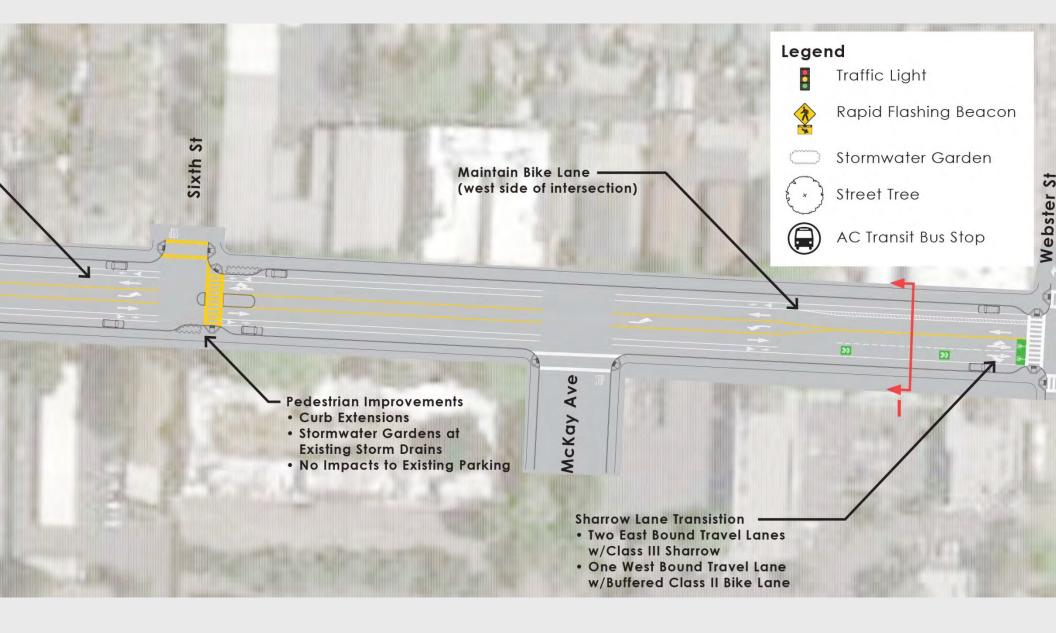


Concept Design: Fifth to Sixth

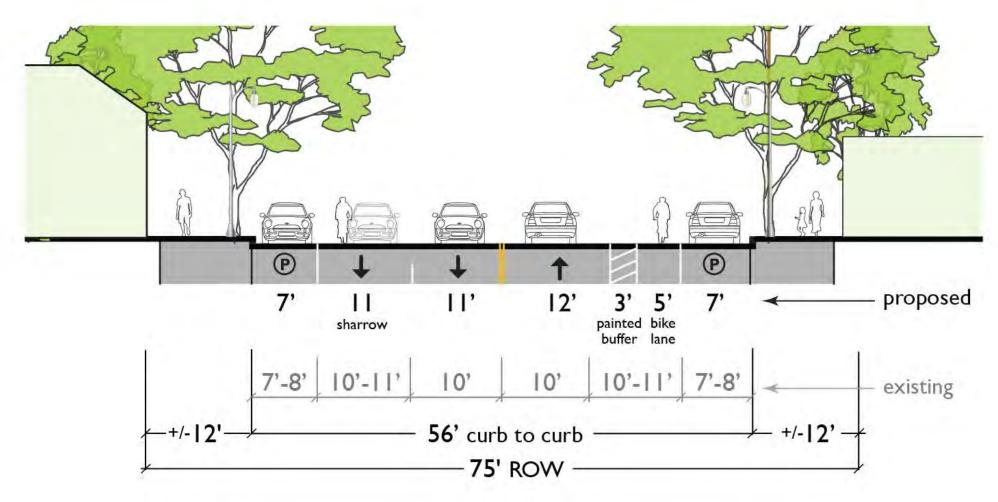


Section H

Concept Design: Sixth to Webster

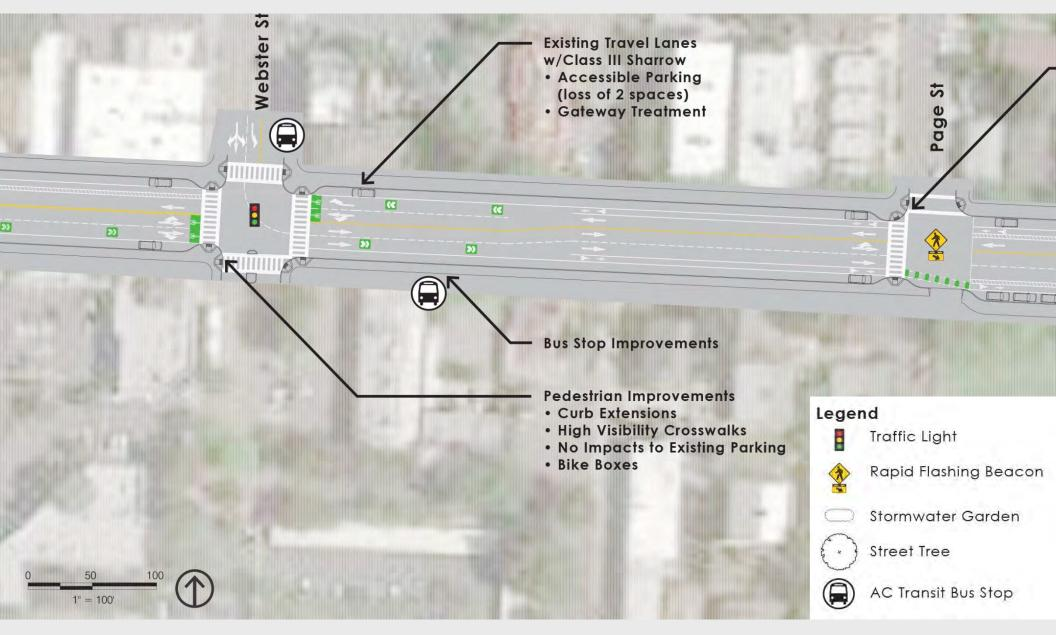


Concept Design: Sixth to Webster

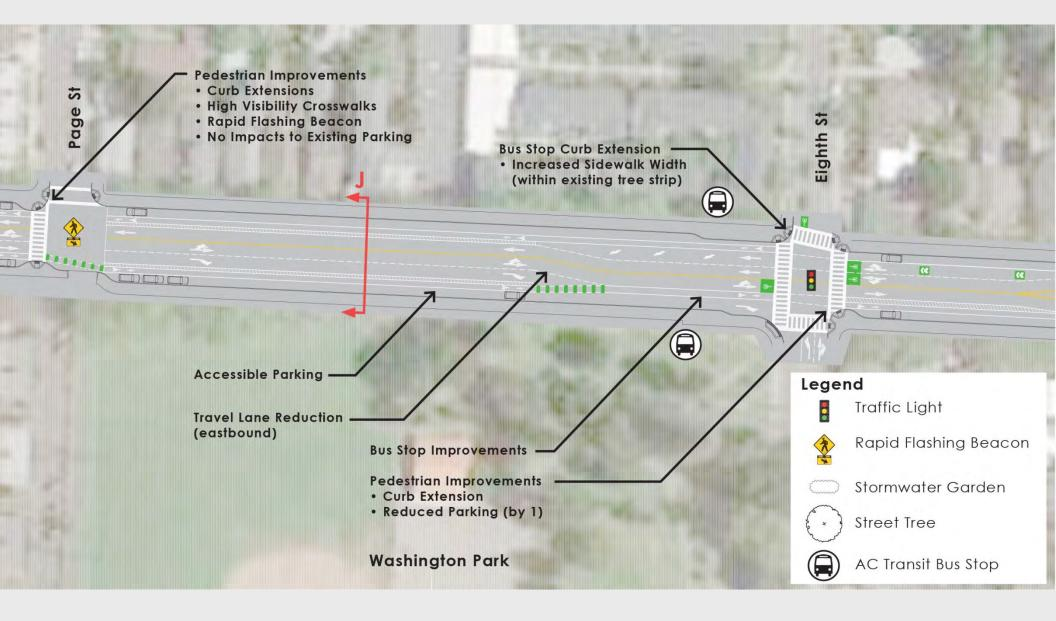


Section I

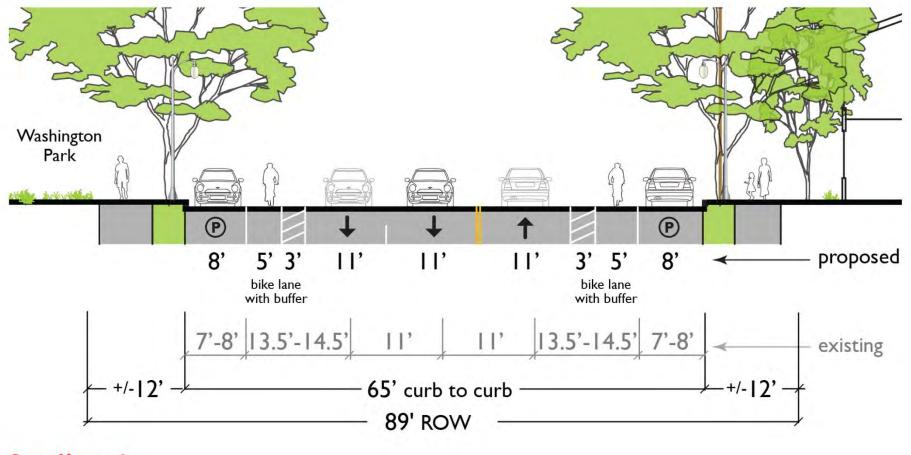
Concept Design: Webster to Page



Concept Design: Page to Eighth



Concept Design: Page to Eighth

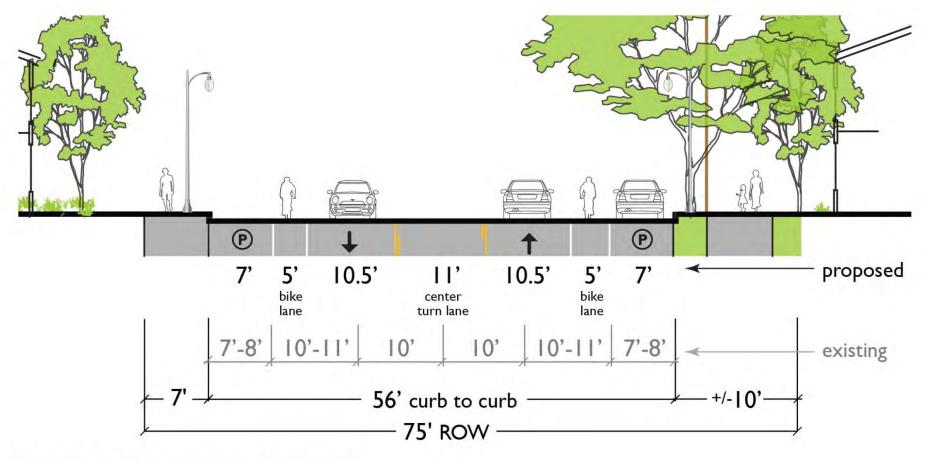


Section J

Concept Design: Eighth to Ninth

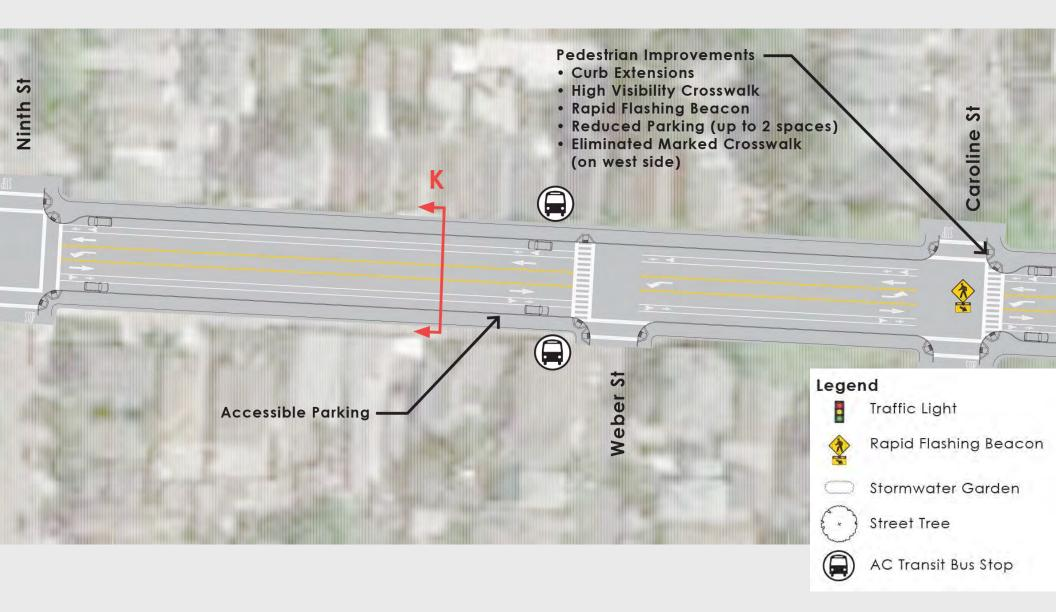


Concept Design: Eighth to Sherman

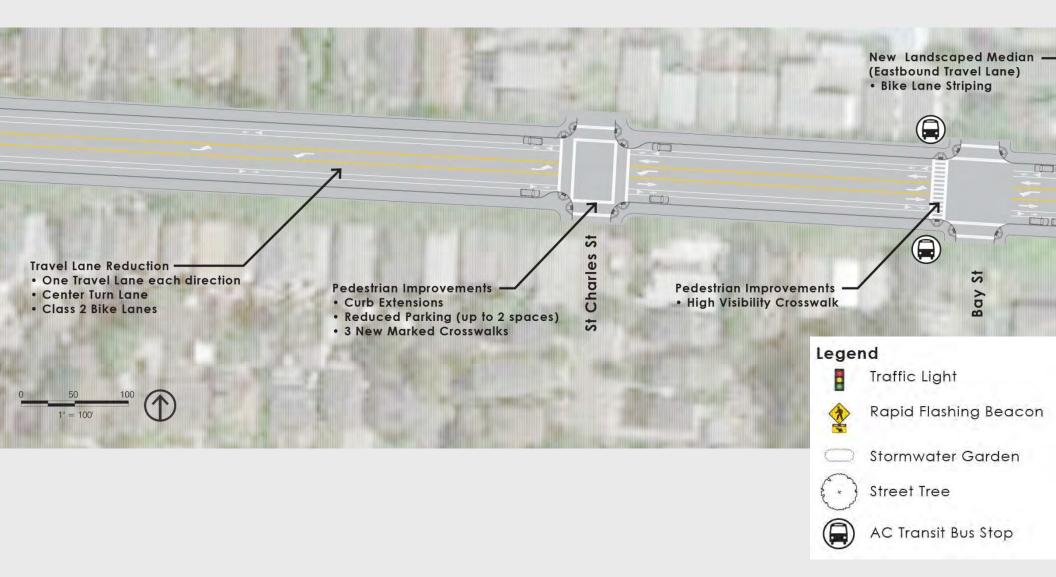


Section K (see next sheet)

Concept Design: Ninth to Caroline



Concept Design: Caroline to Bay

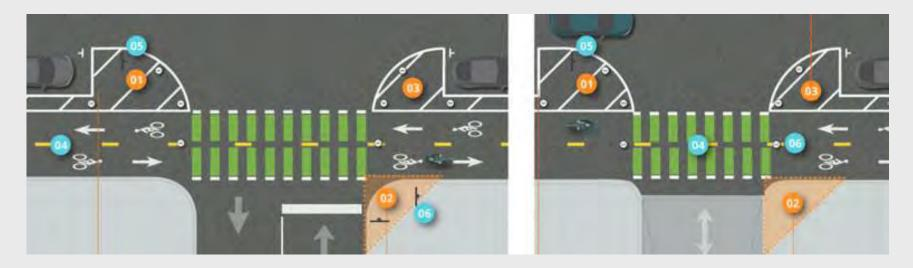


Concept Design: Sherman/Encinal

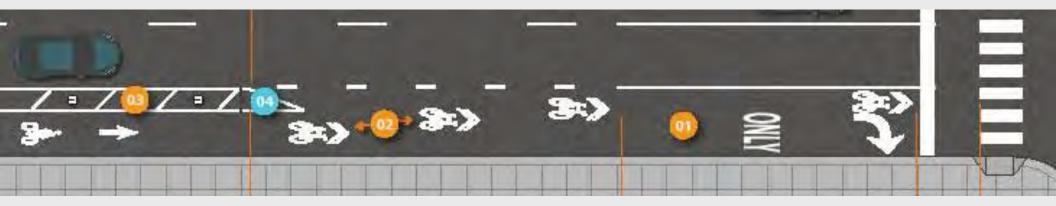


TWO-WAY SEPARATED BIKE LANE (CYCLETRACK)

- Prohibit parking within 20' from edge of driveway, and landscape/street-side elements within 15'
- Skip Striping at Conflict Areas
- Signs: "DO NOT ENTER" with "EXCEPT BICYCLES", or "BIKE LANE" (and/or use a delineator post on the centerline)



- MIXING ZONE: an area where bicyclists and rightturning automobiles merge into one travel lane approaching an intersection.
 - Shared Lane Markings ("Sharrows")
 - Signs: "BEGIN RIGHT TURN LANE YIELD TO BIKES"

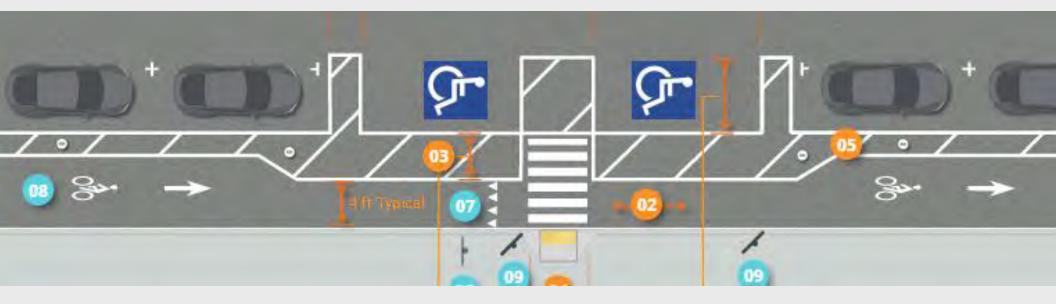


- LATERAL SHIFT: moves cyclists to the left of the motor vehicle right turn lane before vehicles can move right.
 - Skip Striping in Conflict Areas and Bike Boxes
 - Signs: "BEGIN RIGHT TURN LANE YIELD TO BIKES"



ACCESSIBLE PARKING

- 5' wide minimum access aisle provided at street level, and
 3' wide front and/or rear aisles
- Crosswalk and curb ramp connecting access aisle to sidewalk
- Signs: "YIELD HERE TO PEDESTRIANS" at crosswalk



Traffic Analysis (cont.)

Driveway Counts:

	North/East	South/West	Total
Pacific/Main to Lincoln	14	1	15
Lincoln to Third/Taylor	12	4	16
Third/Taylor to Fourth	9	1	10
Fourth to Sherman/Encinal	86	70	156
Total	121	76	197





Two-Way Cycle Track

5YRF782

