



San Leandro operational landscape unit (one of 30 OLUs in Bay Area)

The Oakland Alameda Adaptation Committee (OAAC) coordinates the Oakland Alameda sub-region flood and adaptation projects to protect and restore water quality, habitat, recreation and community resilience.



OAAC: Steering Committee

Agencies

- Caltrans
- City of Alameda
- City of Oakland
- East Bay Regional Park District
- Port of Oakland
- S.F. Bay Regional Water Quality Control Board
- Alameda County Flood Control Agency

Community Partners

- Community Action for a Sustainable Alameda
- Greenbelt Alliance
- Hood Planner/East Oakland Neighborhood Initiative
- Sogorea Te' Land Trust
- West Oakland Environmental Indicators Project





Caltrans®





















OAAC Projects Accomplishments

- Onboarded CMG consultant team and Community Partners
- King Tides Site Walk January 11, 2024
- Project charter
- Existing Conditions Report
- Community Engagement Strategy
- Submitted \$55 million FEMA BRIC grant for BFI/Doolittle Dr/East Oakland areas
- Requested federal funding for Oakland-Alameda Estuary Project
- Initiated discussion on governance next steps with Community Partners and agency stakeholders



King Tides Site Walk





OAAC: Funded Projects (2023-2025)

Oakland-Alameda Adaptation Committee Projects













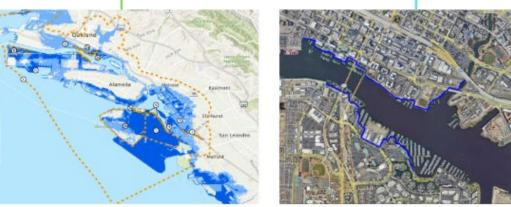




Sub-regional Adaptation Plan

Oakland-Alameda Estuary Adaptation Project

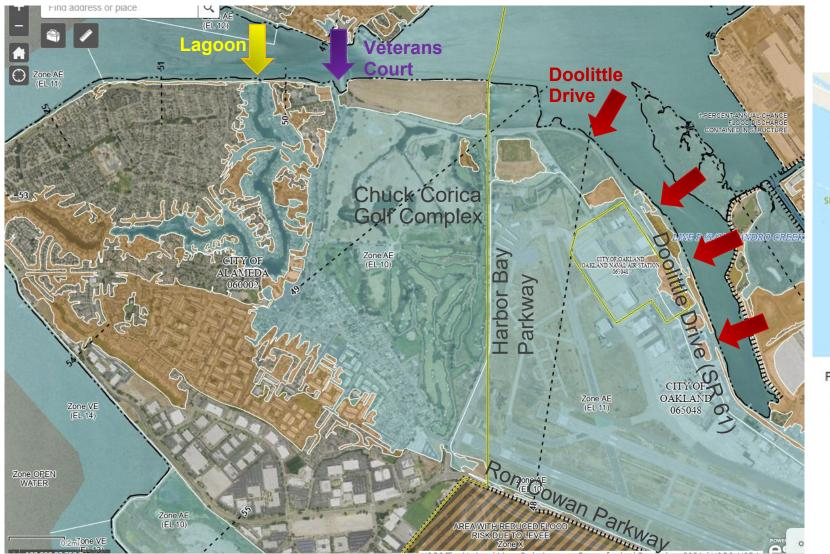
Bay Farm Island Adaptation **Project**







Bay Farm Island/Doolittle Drive Adaptation







.

BFI/Airport CDRZ: BRIC Request



BRIC federal: \$50 m (90%)

Non-federal: \$5.5 m (10%)

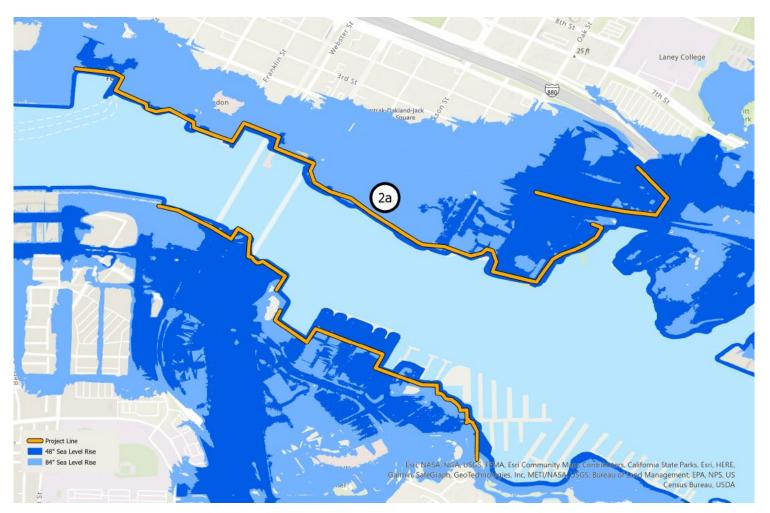
Total: \$55.5 m


Start: 2025

Construction:

2028

Oakland-Alameda Estuary Adaptation Project









OAAC Projects Next Steps

- Adaptation Planning Principles
- Long-term plan shoreline typologies
- First round of community outreach May June
- Draft alternatives